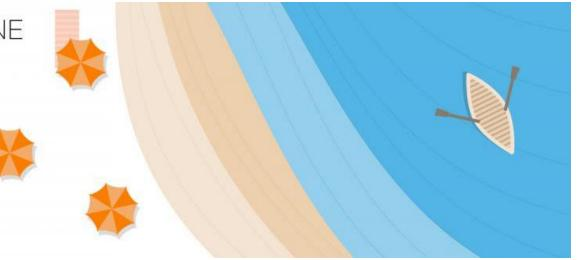
GESTIONE E PREVENZIONE
DEL RISCHIO COSTIERO
DI UN TERRITORIO
IN EVOLUZIONE

#### PISA 8 OTTOBRE 2019

Scuola Normale Superiore Piazza dei Cavalieri 9:00 - 17:30



# Il contributo del programma *Copernicus* al monitoraggio e alla gestione del rischio costiero

Prof. Andrea Taramelli – ISPRA (Istituto Superiore per la Protezione e la Ricerca Delegato nazionale User Forum Copernicus

Ing. Serena Geraldini - ISPRA



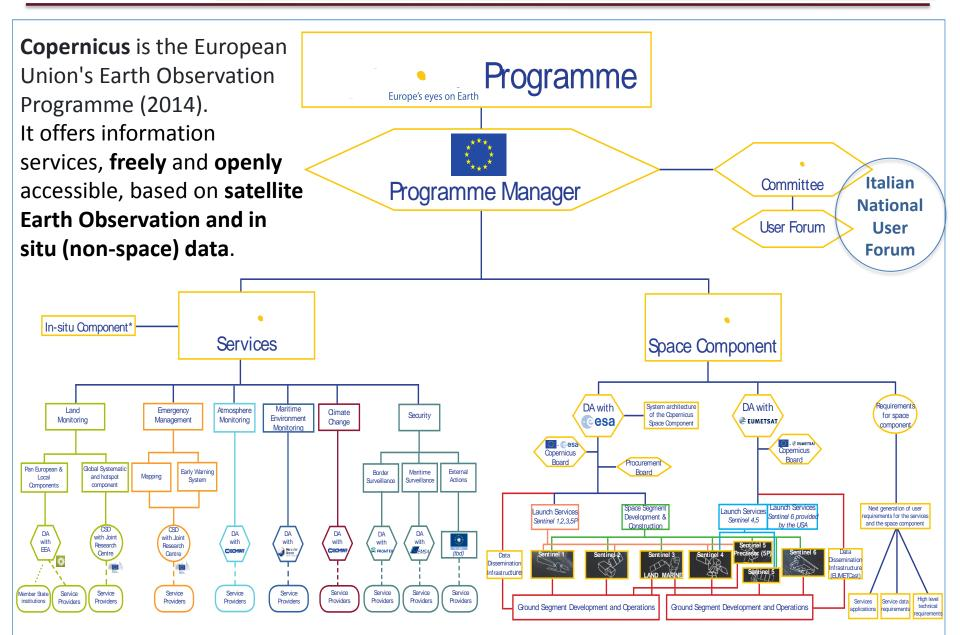








# REGULATION (EU) No 377/2014 OF THE EUROPEAN PARLIAMENT AND OF THE COUNCIL of 3 April 2014 establishing the Copernicus Programme

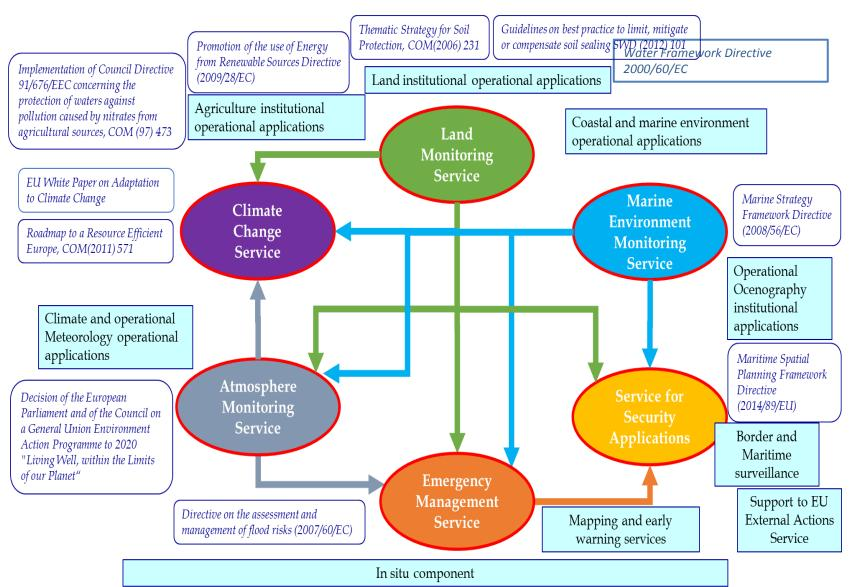






#### Copernicus has been specifically designed to meet user requirements. The Copernicus services deliver near-real-time data on a global level

#### **DOWNSTREAM SERVICE**







## The Copernicus programme is now operational and already demonstrates large benefits for intermediate & end-users.





#### **Downstream: Intermediate** users

- Pre-processing
- Analysis
- Access to high and very high resolution imagery
- Value Added Services
- Fusion of EO imagery with other sources of data
- Display











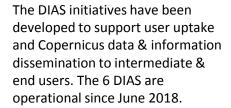












The Copernicus programme, and its 6 core services, is now operational and demonstrates already strong benefits:

Summary

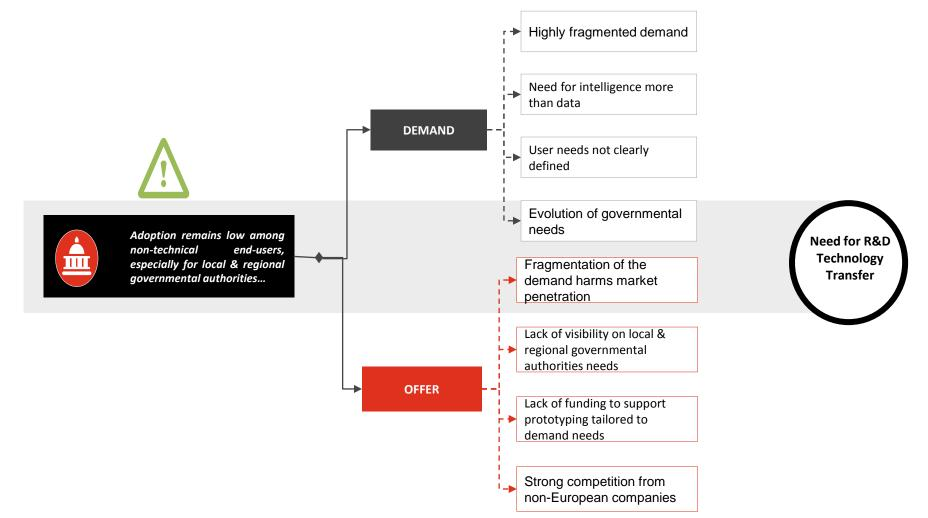
- Intermediate users in Europe: EUR 168 M (2018) and EUR 226 M (2020)\*
- End-users in Europe: EUR 2 700 M (2018) and EUR 3 500 M (2020)\*

Data and Information Access Services





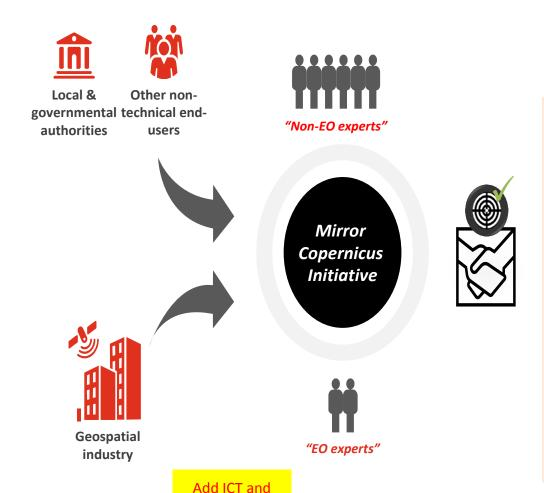
# If intermediate & technical end-users' adoption rate has significantly grow, adoption at local & regional governmental authorities remains low







The different National User Forum working tables aim at bringing together nontechnical end-user, especially institutional ones, and the geospatial industry and research to build a win-win situation



**HPC** actors

#### Summary

#### The initiative aims at:

- Providing end-users, first and foremost for institutional organisations, support to decisionmaking and situational awareness tailored to their operational needs;
- Hosting and making all data relevant for endusers, including both satellite data and other sources of data, accessible in a user-friendly manner;
- Offering an open, scalable and interoperable environment facilitating the development of applications;
- 4. Favouring the access "as a service" of sophisticated information extraction technologies (e.g. Big Data analytics, etc.);
- Setting up a market place bridging demand and supply of value-added geospatial applications and services (i.e. platform for real time management of exchanges).





**The Mirror Copernicus Italian Space Economy Strategic Plan** (CIPE n. 52, 1/12/2016), for the definition of the Italian space policy:

A national initiative to support the development of coastal products as downstream services of Copernicus Core Services.

It is a National action, based on the Public Private Partnership mechanisms for Innovation, that integrates a multiregional cooperation program with the priority national lines of intervention.





















**National Operational** Downstreaming -Mirror Copernicus







Additional (local) remote and in situ data, high resolution numerical models

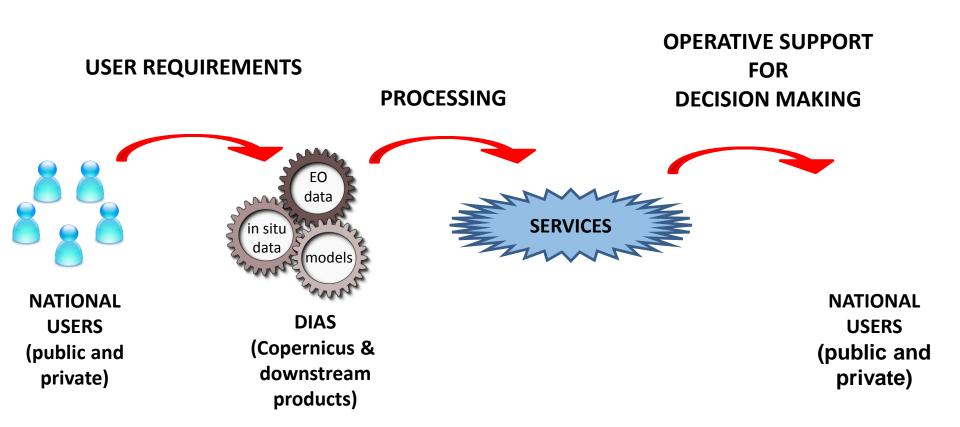




## The Mirror Copernicus Italian Space Economy Strategic Plan

The aim is the exploitation of integrated added value EO products (satellite, in-situ, modelling) at national scale in order to support, as a first step, institutional users, expression of a qualified demand for innovative enabling infrastructures, products and services.

An interactive approach was made consulting institutional users in the fields of **environmental protection, civil protection and defense** to identify the institutional users needs.







8 thematic reference services have been identified based on large institutional users' needs to facilitate the match between demand and offer



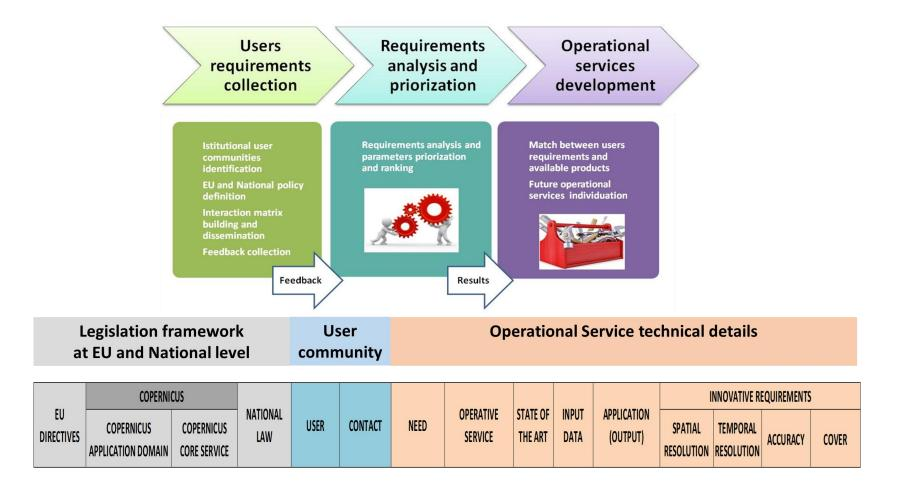




## The Italian user needs survey

A survey was carried consulting institutional users in the fields of environmental protection, civil protection and defense to identify the institutional users needs.

#### **USER REQUIREMENTS ANALYSIS**







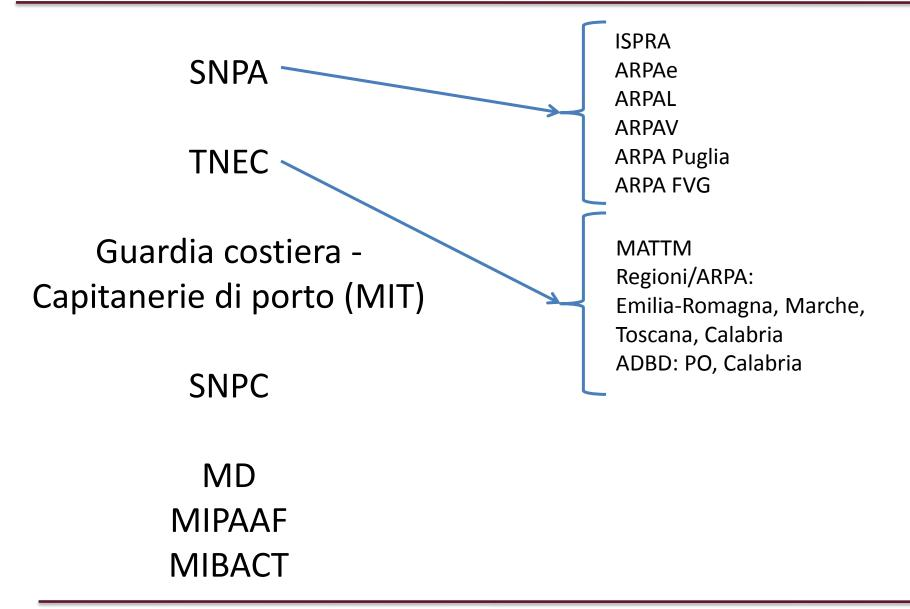
#### THE SURVEY DETAILS

Agenzia/Ente che ha fornito i requisiti						Struttura dell'Agenzia/Ente coinvo				involta	Contatto		
DIRETTIVE EUROPEE D				MINIO APPLICATIVO COPERNICUS			SERVIZIO CO COPERNICU		Legge/regolamento nazionale/regionale				
Obiettivo	SERVIZIO OPERATIVO	REA	mpo ALE/ ERITO	Stato dell'Arte	Dati prodot valor aggiunt INPU	tti a re to in	OUTPUT applicativo			Risoluzione Temporale	Accuratezza /Livello Processing dato immagine	Copertura	
Investimento ad oggi						Stima futuri investimenti				Note			






#### THE SURVEY: INSTITUTIONAL COASTAL USERS







## Elaborazione dei requisiti per l'utenza costiera: Riferimenti normativi ed esigenze evidenziate

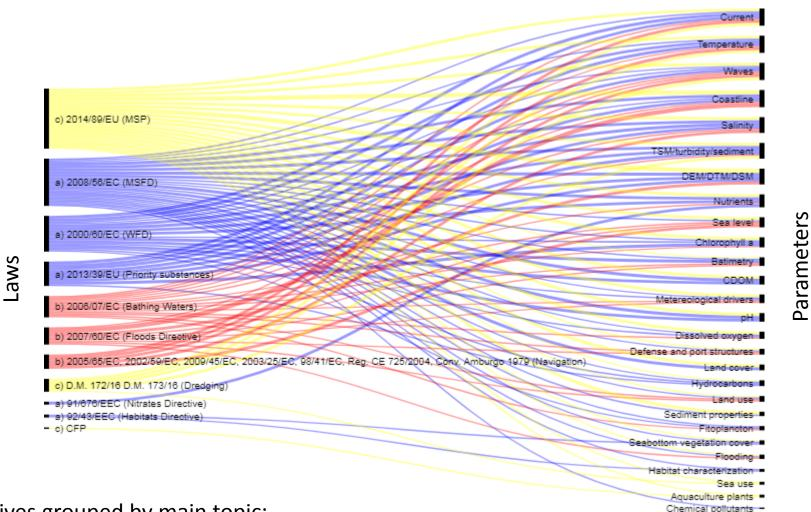






## The Italian user needs survey

The analysis of the survey data shows relations between laws to be enforced, requested environmental parameters and potential services producing such parameters.



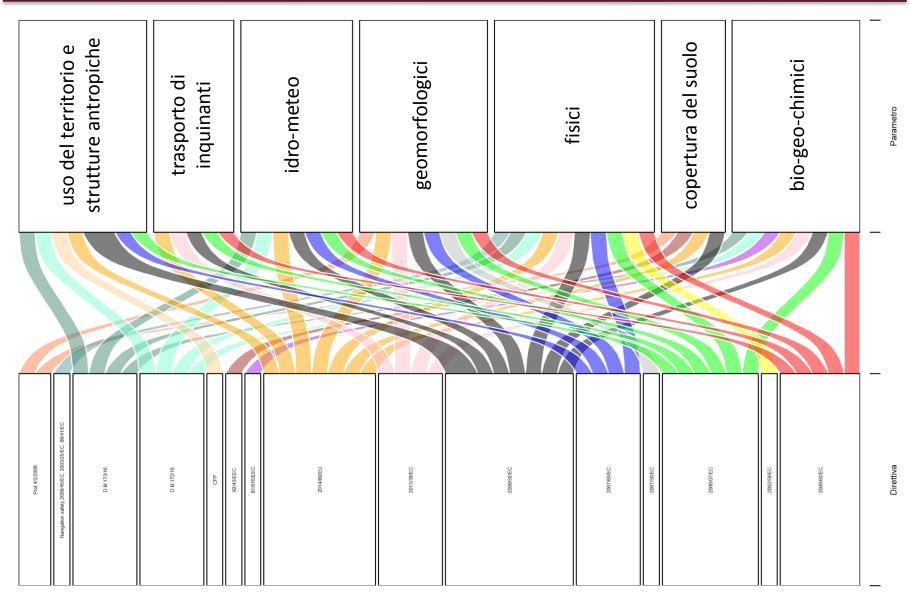
Directives grouped by main topic:

blue= environmental protection; red=risk and human health; yellow= anthropic activities





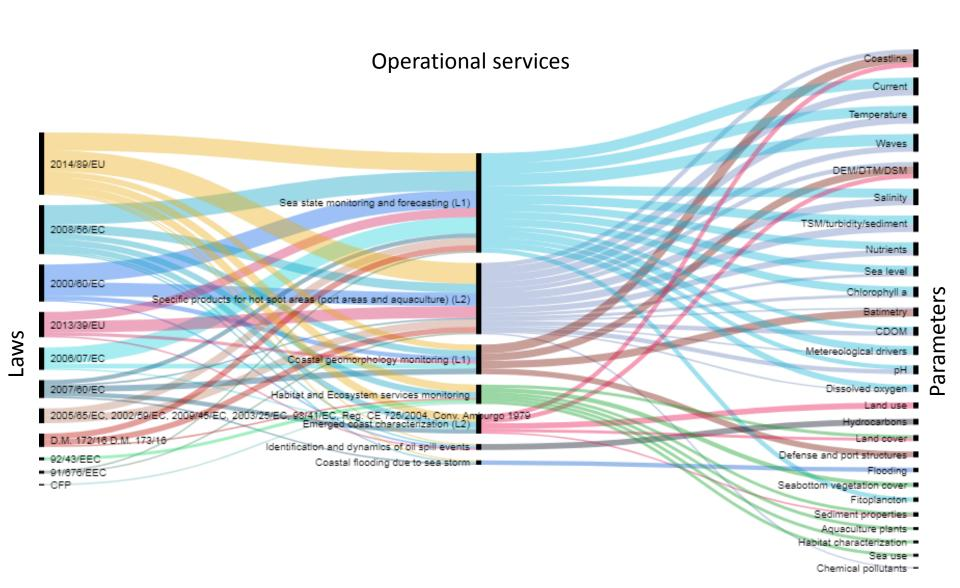
## Elaborazione dei requisiti per l'utenza costiera: Riferimenti normativi e tipologie di monitoraggi richiesti







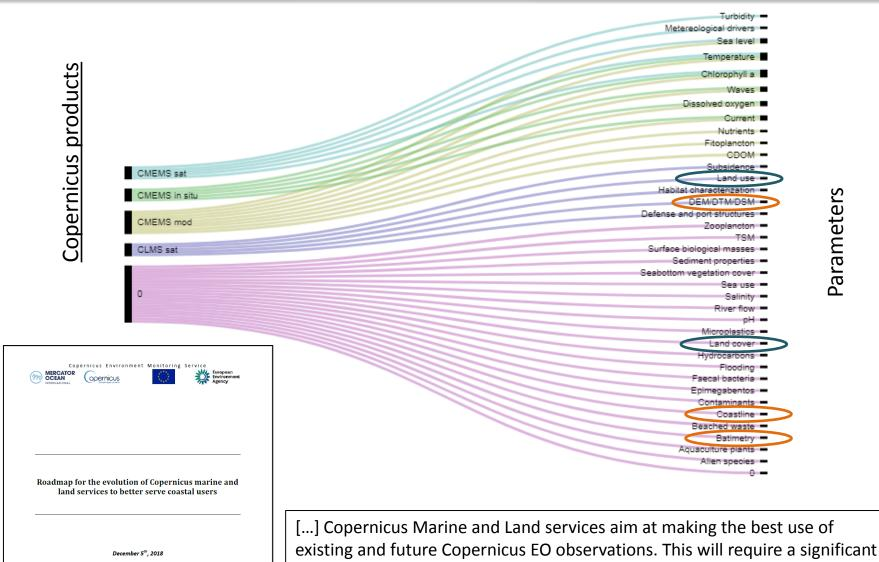
## The Italian user needs survey







### **Copernicus products / user needs**



Long term strategy

existing and future Copernicus EO observations. This will require a significant evolution of Copernicus Marine and Land core monitoring services and a strengthening of the links with downstream coastal monitoring activities organized both in the public (member states) and private sectors. [...]





# Elaborazione dei requisiti per l'utenza costiera: criteri per l'elaborazione dei servizi

- •Partire dai requisiti di legge (rafforzare e completare i monitoraggi dei parametri richiesti dalle normative)
- •Mettere a sistema le parti comuni a più servizi
- •Valorizzare l'integrazione di prodotti in-situ da remoto e modellistici
- •Inserire solo prodotti consolidati dal punto di vista dell'affidabilità dei risultati e pronti per l'operatività
- •Dare importanza prioritaria alla validazione del dato

	RVIZI ⁄IATICI	BUYERS GROUP	IN RE	ONE SERVIZIO EAL TIME  DRIVEN = M	IN TEMP	ONE SERVIZIO O DIFFERITO  DRIVEN = M	NORMATIVA DI RIFERIMENTO	
				ATA DRIVEN= S		TA DRIVEN= S		
cod	nome		Primo Livello	Secondo Livello	Primo Livello	Secondo Livello	EU	Nazionale

- Definizione (obiettivi operativi in relazione ai compiti istituzionali e normativa di riferimento)
- Stato dell'arte
- Requisiti minimi d'innovatività (requisiti non derogabili)





#### **Conclusions**

- ✓ Needs of strong interaction with the National Institutional services and expert Knowledge
- ✓ Needs for the IN-situ national data
- ✓ Final definition of what is the thresholds value between Core services and Donwstreaming services

✓ Trans border discussion initiative for European Coastal services: The MED7 Initiative (MS: Portugal, Spain, France, Italy, Malta, Greece, Cyprus)







# Thank you!

andrea.taramelli@isprambiente.it serena.geraldini@isprambiente.it

Thanks to Antonello Bruschi and ISPRA team.